

2020 Community Profile

Bay, AR

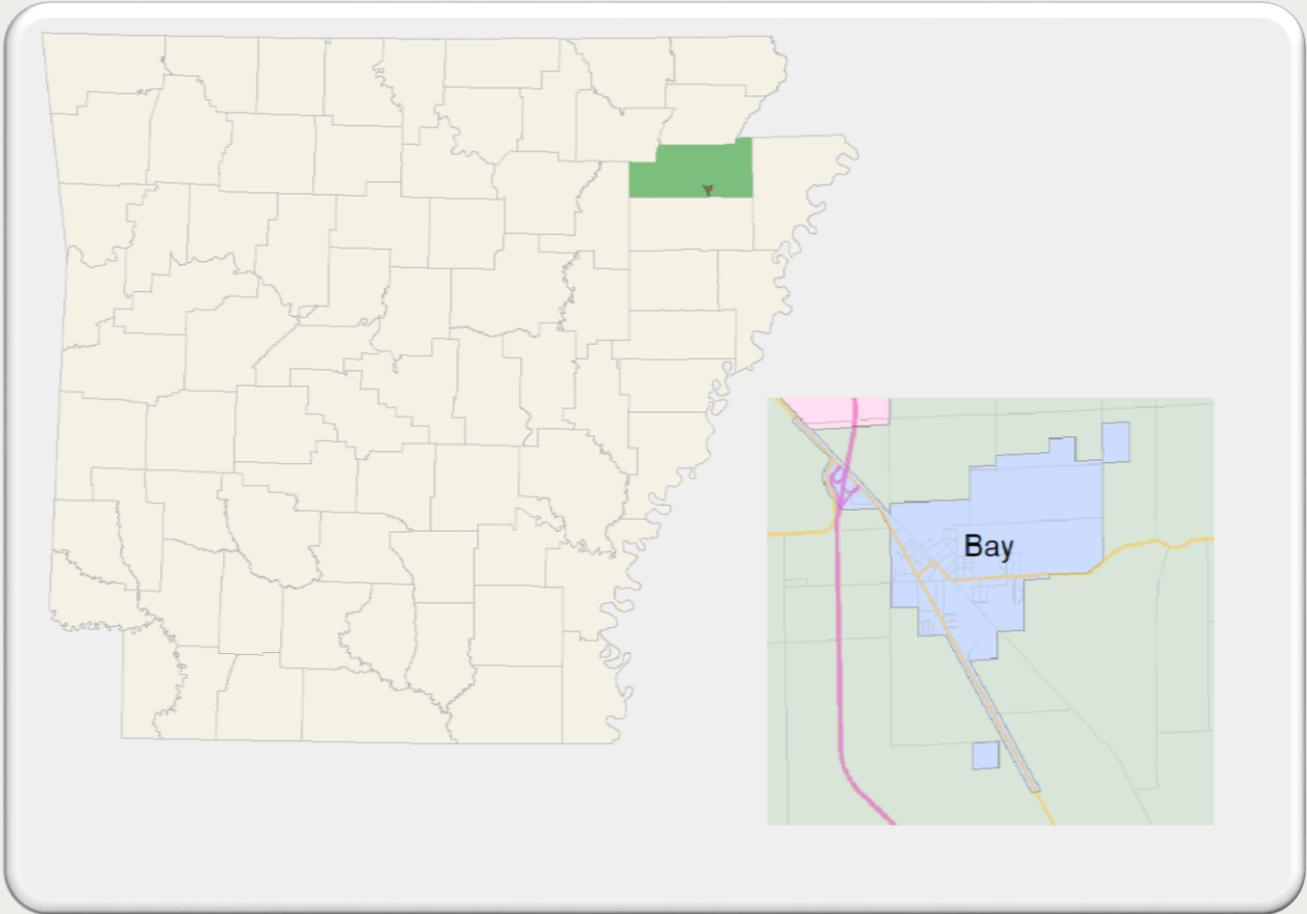


Prepared by:

Northeast Arkansas Regional Transportation
Planning Commission



City of Bay



Please be advised that all figures and statistics displayed in this document are based on data provided by the 2018 American Community Survey Projections from the U.S. Census Bureau. For more information, please visit:

<https://www.census.gov/programs-surveys/acs/>



Bay Demographics



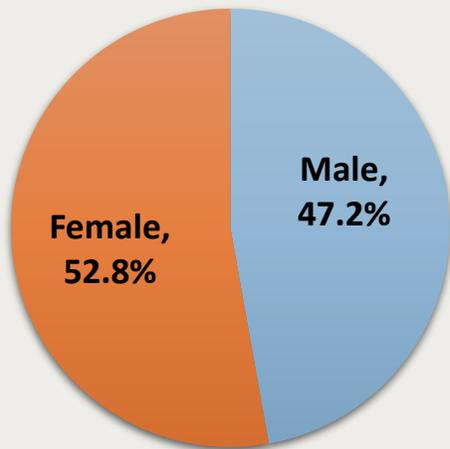
Total Estimated Population of Bay



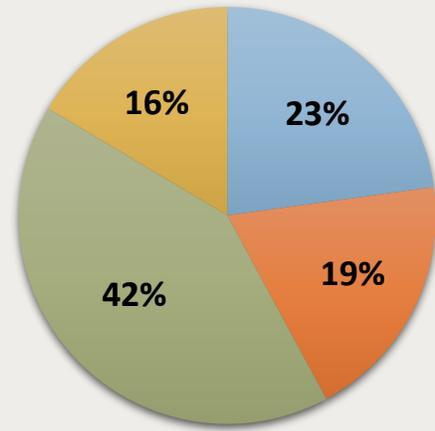
2,077

Population Breakdown

Bay Population by Sex



Bay Population by Age



Under 18 18-34
35-64 65 & Over



Bay Housing Statistics

Total Inhabited Households > 789

Total Housing Units > 894

Owner Occupied Units > 62%

Average Household Size > 2.63

Renter Occupied Units > 38%

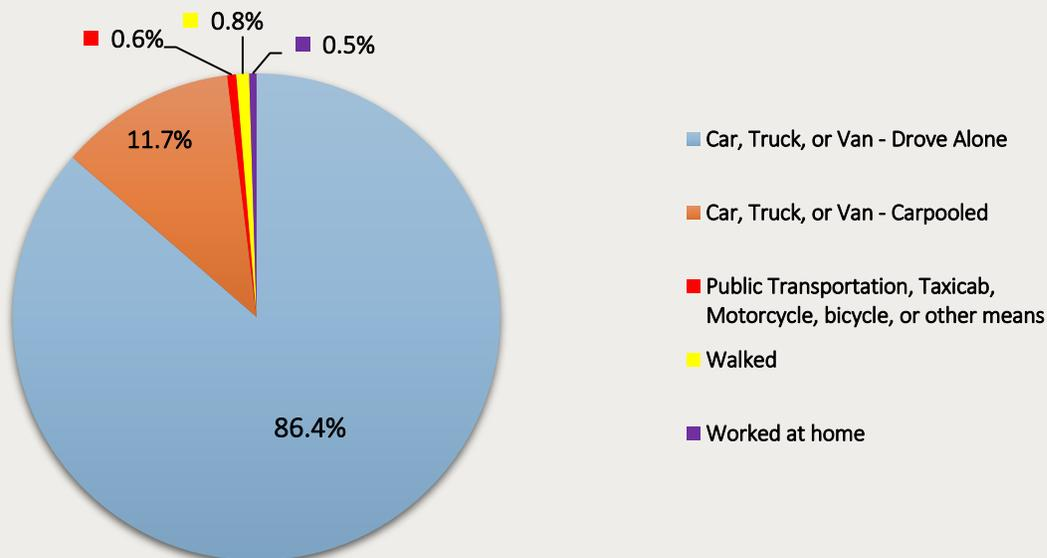
Bay Transportation Statistics



Workers 16 and Over > 829

Mean Travel Time to Work > 20.7 Minutes

Bay Population by Modes of Transport to Work




Bay Education Statistics

Education Breakdown for Bay (Ages 25 and Over)

Less than 9 th Grade:	5.2%	9 th to 12 th Grade, No Diploma:	11.5%
High School Graduate (or Equivalent):	45.7%	Some College, No Degree:	21.3%
Associates Degree:	6.1%	Bachelor's Degree:	5.7%
Graduate or Professional Degree:	4.6%		

Bay Economic Statistics



Median Household Income > \$41,397

Mean Household Income > \$56,669

Poverty Level Overview for Bay

Persons Below Poverty Level: 331 or 16.1%

Persons Below Poverty Level (Under 18 years): 108 or 23.2%

Persons Below Poverty Level (60 years and Over): 50 or 10.1%

Household Income Range for Bay

